


CONSTRUCTION PLANS FOR: ATHLETIC FIELDS

PREPARED FOR: GULF COAST STATE COLLEGE BAY COUNTY COUNTY, FL

PREPARED BY:





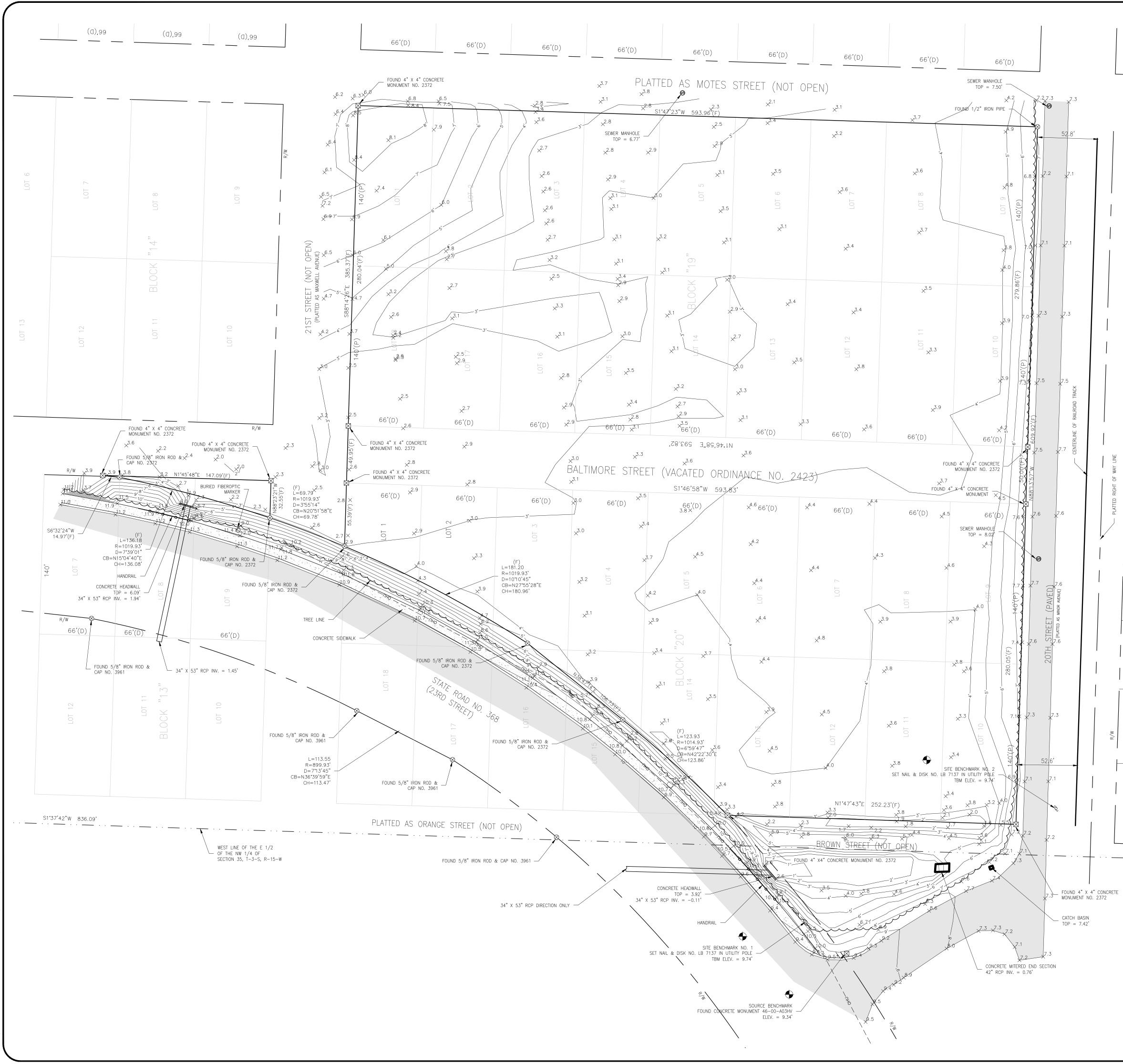
782.010 - NUMBER PROJECT IFB GCSC# 1 - 2015/2016 JULY 13 ,2015



BIDDING PURPOSES ONLY NOT FOR CONSTRUCTION

REV. NO.	REV. DATE	REVISION DESCRIPTION	RELEASED TO	RELEASE DATE

— DRAWING INDEX—	
TITLE	<u>.NO</u>
BOUNDARY & TOPOGRAPHIC SURVEY	S1
GENRAL NOTES	C1
	C2
CLEARING & EROSION CONTROL PLAN GRADING PLAN	C3
SNOITCES SLIATED RET	C4
AWMROTS	C5
SETON PPPW SWPP	C6
DETAILS	C7



10, 2015 (15: 22: 36 EST)
 782.010 GCSC SOFTBALL FIELD PARKING LOT\SURVEY DWG\782010-E

<u>DESCRIPTION:</u>

THAT PORTION OF BLOCKS 13 AND 20, LYING EASTERLY OF STATE ROAD NO. 368, AND ALL OF BLOCK 19, PLAT OF CITY LOTS SITUATED IN THE EAST HALF OF THE NORTHWEST QUARTER OF SECTION 35, TOWNSHIP 3 SOUTH, RANGE 15 WEST, BAY COUNTY, FLORIDA ACCORDING TO THE PLAT RECORDED IN PLAT BOOK 4, PAGE 51, IN THE PUBLIC RECORDS OF BAY COUNTY, FLORIDA.

BALTIMORE STREET VACATED BY ORDINANCE NUMBER 2423.

SURVEYOR'S NOTES:

ALSO:

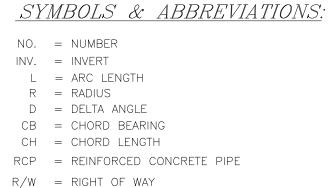
- BEARINGS SHOWN HEREON ARE REFERENCED TO FLORIDA STATE PLANE COORDINATES, NORTH ZONE, NAD 1983/90, U.S. SURVEY FEET, BASED ON FDOT CONCRETE MONUMENT NUMBER 46-00-A03HV.
 VERTICAL DATUM SHOWN HEREON IS REFERENCED TO NAVD 1988, BASED ON FDOT
- CONCRETE MONUMENT NUMBER 46-00-A03HV. 3. THIS SURVEY, MAP, AND REPORT IS NOT VALID WITHOUT THE SIGNATURE AND ORIGINAL RAISED SEAL OF A FLORIDA LICENSED SURVEYOR AND MAPPER. ADDITIONS OR DELETIONS TO SURVEY MAPS OR REPORTS BY OTHER THAN THE SIGNING PARTY OR PARTIES IS PROHIBITED WITHOUT WRITTEN CONSENT OF THE SIGNING PARTY OR
- PARTIES.
 FLOOD NOTE: BY GRAPHIC PLOTTING ONLY; THE PROPERTY SHOWN HEREON LIES IN ZONE X (NO MINIMUM FLOOR ELEVATION REQUIRED) AS PER THE FEDERAL EMERGENCY MANAGEMENT AGENCY'S FLOOD INSURANCE RATE FOR BAY COUNTY, FLORIDA; SEE COMMUNITY PANEL NO. 120004 0336 H; WHICH BEARS A REVISED DATE OF JUNE 6,
- SOURCE OF INFORMATION: PREVIOUS SURVEY BY BUCHANAN & HARPER, INC., JOB NUMBER 9272, DATED MAY 6, 2009, AND FIELD SURVEY.
 NO TITLE SEARCH, TITLE OPINION OR ABSTRACT WAS PERFORMED BY, NOR PROVIDED TO PREPISE DISH, INC. FOR THE SUBJECT PROPERTY. THERE MAY BE DEEDS OF
- TO PREBLE-RISH, INC., FOR THE SUBJECT PROPERTY. THERE MAY BE DEEDS OF RECORD, UNRECORDED DEEDS, EASEMENTS, ENCROACHMENTS, RIGHT-OF-WAYS, BUILDING SETBACKS, RESTRICTIVE COVENANTS OR OTHER INSTRUMENTS WHICH COULD AFFECT THE BOUNDARIES OR USE OF THE SUBJECT PROPERTY. 7. THE PROPERTY SURVEYED IS VACANT AND HEAVILY WOODED.
- NO UNDERGROUND UTILITIES, UTILITY LINES, FOUNDATIONS, OR OTHER UNDERGROUND STRUCTURES HAVE BEEN LOCATED BY PREBLE-RISH, INC., EXCEPT AS SHOWN.
 NO ATTEMPT HAS BEEN MADE BY PREBLE-RISH, INC. TO LOCATE OR DETERMINE
- ENVIRONMENTAL WETLAND LINES, IF ANY EXIST. 10. THERE MAY BE ADDITIONAL RESTRICTIONS NOT SHOWN ON THIS SURVEY THAT MAY BE FOUND IN THE PUBLIC RECORDS OF BAY COUNTY, FLORIDA. 11. DATE OF FIELD SURVEY: FEBRUARY 20, 2015.

<u>SOURCE BENCHMARKS:</u>

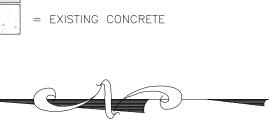
 FOUND CONCRETE MONUMENT 46-00-A03HV - ELEVATION = 9.34'
 FOUND CONCRETE MONUMENT 46-00-A06HV - ELEVATION = 13.44' (NOT GRAPHICALLY SHOWN)

SITE BENCHMARKS:

1.	SET	NAIL	&	DISK	NO.	LB	7137	IN	UTILITY	POLE	_	ELEVATION	=	9.74'
2.	SET	NAIL	&	DISK	NO.	LB	7137	IN	UTILITY	POLE	_	ELEVATION	=	8.41'



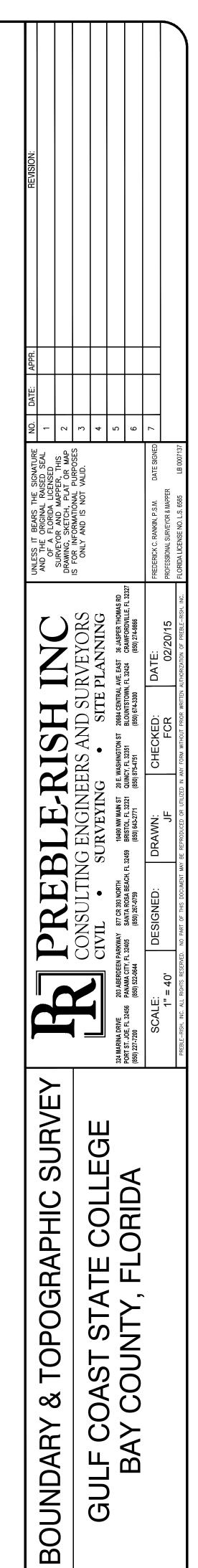
- = RIGHT OF WAY
- \otimes = FOUND IRON ROD OR IRON PIPE \boxtimes = FOUND CONCRETE MONUMENT
- -- = TRAFFIC SIGN
- INTERFECTIONSANITARY SEWER MANHOLE
- = TEMPORARY BENCHMARK
- \mathcal{O} = UTILITY POLE \times ^{10.38} = SPOT ELEVATION AT "X"
- -----они------= OVERHEAD UTILITY LINE
 - = EXISTING ASPHALT PAVEMENT



GRAPHIC SCALE

(IN FEET)

1 inch = 40 ft.



PROJECT NO.

782.010

SHEET

S1

1.	THE BENCHMARK DATUM USED FOR THE PLANS IS NAVD88.
2.	ANY PUBLIC LAND CORNER OR MONUMENT THAT PERPETUATES BAY COUNTY RIGHT OF WAY WITHIN THE PROJECT LIMITS IS TO BE PROTECTED BY THE CONTRACTOR. IF A MONUMENT IS IN DANGER OF BEING DESTROYED THE CONTRACTOR IS TO ENSURE THAT IT IS PROPERLY REFERENCED AND RESET PRIOR TO PROJECT COMPLETION. TH MONUMENTS SET SHALL MEET MINIMUM TECHNICAL STANDARDS AS DEFINED IN 61G17, F.A.C. AND CURRENT BAY COUNTY SURVEYING STANDARDS.
3.	THE CONTRACTOR SHALL NOT BRING ANY HAZARDOUS MATERIALS ONTO THE PROJECT. SHOULD THE CONTRACTOR REQUIRE SUCH MATERIALS FOR PERFORMING THE CONTRACTED WORK, THE CONTRACTOR SHALL REQUEST, IN WE WRITTEN PERMISSION FROM THE PROJECT ADMINISTRATOR. THE CONTRACTOR SHALL PROVIDE THE PROJECT ADMINISTRATOR WITH A COPY OF THE MATERIAL SAFETY DATA SHEET (MSDS) FOR EACH HAZARDOUS MATERIAL PROPOSED FOR USE. THE CONSTRUCTION PROJECT ADMINISTRATOR SHALL COORDINATE WITH THE ENGINEER OF RECORD PRIOR TO ISSUING WRITTEN APPROVAL TO THE CONTRACTOR. SINCE STATE LAW DOES NOT TREAT PETRO PRODUCTS THAT ARE PROPERLY CONTAINERIZED AND INTENDED FOR EQUIPMENT USE AS A HAZARDOUS MATERIAL SUCH PRODUCTS DO NOT NEED A MSDS SUBMITTAL.
4.	ANY KNOWN OR SUSPECTED HAZARDOUS MATERIAL FOUND ON THE PROJECT SHALL IMMEDIATELY BE REPORTED T THE CONSTRUCTION PROJECT ADMINISTRATOR WHO SHALL DIRECT THE CONTRACTOR TO PROTECT THE AREA OF KNOWN OR SUSPECTED CONTAMINATION FROM FURTHER ACCESS. THE CONSTRUCTION PROJECT ADMINISTRATOR NOTIFY THE PROJECT MANAGER OF DISCOVERY. THE PROJECT MANAGER WILL ARRANGE AN INVESTIGATION, IDENTIFICATION AND REMEDIATION OF THE HAZARDOUS MATERIAL. THE CONTRACTOR SHALL NOT RETURN TO THE OF CONTAMINATION UNTIL APPROVAL IS PROVIDED BY THE CONSTRUCTION PROJECT ADMINISTRATOR.
5.	THE CONTRACTOR SHALL NOTIFY UTILITY OWNERS THROUGH SUNSHINE ONE CALL OF FLORIDA, INC. TWO BUSINES DAYS IN ADVANCE OF BEGINNING CONSTRUCTION ON THE JOB SITE. CALL 1-800-432-4770 AND 811 (NATIONWIDE TOL FREE UTILITY LOCATE). THE LOCATION OF THE UTILITIES SHOWN ON THE PLANS ARE APPROXIMATE ONLY. THE EXAC LOCATION SHALL BE DETERMINED BY THE CONTRACTOR DURING CONSTRUCTION.
6.	INFORMATION SHOWN ON THE PLANS CONCERNING THE TYPE AND LOCATION OF UNDERGROUND AND OVERHEAD UTILITIES IS BASED ON DATA PROVIDED BY UTILITY OWNERS, AVAILABLE RECORDS, AND FIELD SURVEYS. THE PLAN NOT SHOW ALL UTILITIES WITHIN PROJECT LIMITS, EITHER ACTIVE OR PLACED OUT-OF-SERVICE, OR THAT SAID UTIL ARE ACTUALLY IN THE HORIZONTAL OR VERTICAL POSITIONS SHOWN IN THE PLANS. DETERMINE THE TYPE AND LOCATION OF ALL UTILITIES TO ESTABLISH THEIR LOCATIONS AND TO AVOID DAMAGE TO UNDERGROUND UTILITIES.
7.	UTILITY ADJUSTMENTS ARE TO BE PERFORMED BY THE UTILITY OWNERS UNLESS OTHERWISE NOTED.
8.	SWEEPING SHALL OCCUR DAILY OR AFTER SUCH EVENTS AS CAUSE TRACKING ONTO STREET. WATER TRUCKS SHA USED FOR DUST CONTROL, IF NECESSARY.
9.	ALL PROPOSED GROUND ELEVATIONS ARE FINISHED SOD ELEVATIONS. FINISH EARTHWORK GRADING SHALL BE 0.2 BELOW ELEVATIONS SHOWN TO ALLOW FOR SOD THICKNESS.
10.	SODDING INCLUDES MAINTAINING SLOPES AND SOD UNTIL COMPLETION AND ACCEPTANCE OF TOTAL PROJECT OR GROWTH IS ESTABLISHED, WHICHEVER COMES LAST. UNTIL THEN, ALL EROSION, SILTATION AND MAINTENANCE OF GRADES IS THE RESPONSIBILITY OF THE CONTRACTOR.
11.	WHERE EXCAVATIONS ARE IN CLOSE PROXIMITY OF TREES NOT SHOWN AS BEING REMOVED, THE CONTRACTOR SH USE EXTREME CARE IN NOT DAMAGING THE ROOT SYSTEM. NO EQUIPMENT, SUPPLIES, OR VEHICLES SHALL BE STO OR PARKED WITHIN THE DRIP LINE OF TREES TO REMAIN AND BE PRESERVED. IT SHALL BE THE RESPONSIBILITY OF CONTRACTOR TO INFORM ALL EMPLOYEES AND SUBCONTRACTORS OF THIS REQUIREMENT AND TO ENFORCE SAME
12.	ALL INLETS SHALL BE PROTECTED AS PER FDEP BEST MANAGEMENT PRACTICES, AND THE FDEP/FDOT EROSION AN SEDIMENT CONTROL HANDBOOK.
13.	THE CONTRACTOR SHALL PROTECT ALL GRASSED AREAS FROM DISCARDED CONCRETE AND EXCESS MATERIALS. A DISCARDED CONCRETE AND EXCESS MATERIALS SHALL BE REMOVED FROM THE RIGHT-OF-WAY (OR JOB SITE) ON A DAILY BASIS.
14.	THE CONTRACTOR SHALL DISPOSE OF ALL DEBRIS UPON COMPLETION OF THE PROJECT.
15.	THE EROSION CONTROL PLAN SHALL BE IN ACCORDANCE WITH THE FDOT/FDEP EROSION & SEDIMENT CONTROL HANDBOOK.
16.	ALL FILL MATERIAL SHALL BE SELECT FILL AS DEFINED BY FDOT DESIGN STANDARD INDEX 505.
17.	DEWATERING: SHOULD LOWERING OF GROUNDWATER BE NECESSARY FOR THE INSTALLATION OF CONCRETE STRUCTURES, OR TO PREVENT LATERAL MOVEMENT OF CONCRETE ALREADY PLACED, SUCH LOWERING SHALL BE ACCOMPLISHED BY MEANS OF A WELL POINT SYSTEM OR OTHER APPROVED MEANS, AT CONTRACTOR'S EXPENSE. COMPREHENSIVE PLANS FOR DEWATERING OPERATIONS, IF USED, SHALL BE SUBMITTED BY THE CONTRACTOR PRI TO INSTALLATION. THE CONTRACTOR SHALL BE RESPONSIBLE FOR ALL PERMITTING ASSOCIATED WITH DEWATERING
18.	THE CONTRACTOR SHALL BE RESPONSIBLE FOR ACQUIRING NPDES PERMIT.
19.	THE CONTRACTOR SHALL REPAIR OR REPLACE ANY METERS, VALVES, SERVICE LATERALS, FIRE HYDRANTS, MAINS, WATER, WASTEWATER, OR GAS FACILITIES DAMAGED DURING CONSTRUCTION AT NO ADDITIONAL COST.
20.	ALL PROPOSED INLETS SHALL HAVE 18" SUMP BOTTOMS ,OPEN BOTTOMS SHALL NOT BE ALLOWED IN AREAS WHER HIGH GROUNDWATER EXISTS.
21.	ALL DEMOLISHED MATERIALS SHALL BE REMOVED FROM SITE AND DISPOSED OF IN A LEGAL MANNER.
22.	CONTRACTOR SHALL PROVIDE (5) SIGNED AND SEALED AS-BUILT SURVEYS PREPARED BY A REGISTERED FLORIDA SURVEYOR. A DIGITAL (AUTOCAD) FILE SHALL ALSO BE PROVIDED.

GRADING, DRAINAGE, AND EARTH WORK NOTES:

CONSTRUCTION:

- 1. ALL AREAS DISTURBED BY CONSTRUCTION ACTIVITIES SHALL BE SEEDED, MULCHED, SODDED, STABILIZED, OR PLANTED WITH OTHER APPROVED LANDSCAPE MATERIAL, WITHIN FIVE (5) DAYS AFTER SUBSTANTIAL COMPLETION.
- 2. ALL WASTE MATERIAL SHALL BE DISPOSED OF OFFSITE IN ACCORDANCE WITH APPLICABLE REGULATIONS .
- PROPOSED SPOT ELEVATIONS REPRESENT GROUND SURFACE GRADE UNLESS OTHERWISE NOTED ON DRAWINGS.
- 4. TESTING SHALL BE IN GENERAL CONFORMANCE WITH THE FDOT SPECIFICATIONS FOR ROAD AND BRIDGE CONSTRUCTION, LATEST EDITION. SELECTION AND CONTRACTING WITH THE 3RD PARTY TESTING FIRMS SHALL BE THE RESPONSIBILITY OF THE OWNER. IT SHALL BE THE RESPONSIBILITY OF THE OWNER TO COORDINATE AND SCHEDULE ALL 3RD PARTY TESTS, AND PROVIDE TO THE ENGINEER OF RECORD. CONTRACTOR SHALL NOTIFY THE OWNER UPON COMPLETION OF EACH LIFT AND PROVIDE 48 HOURS FOR 3RD PARTY TESTING TO OCCUR.
- 5. TOP SOIL SHALL BE PLACED IN AREAS WHERE SOD IS PROPOSED, PRIOR TO INSTALLATION OF SOD.
 6. ALL CONSTRUCTION AREAS NEAR WETLANDS ARE TO BE MONITORED CLOSELY FOR EROSION. SILT FENCE AND HAY BALES SHALL BE USED IN THESE AREAS. CONTRACTOR SHALL FOLLOW ALL
- THE FDEP/COE DREDGE AND FILL PERMIT REQUIREMENTS IF APPLICABLE. SEE SPECIFICATIONS.ALL SPOIL MATERIAL SHALL BE PLACED ON THE UPLAND SIDE OF ANY SLOPED CONSTRUCTION AREA.
- 8. THE CONTRACTOR SHALL TAKE WHATEVER STEPS NECESSARY TO PREVENT EROSION INTO NEARBY WETLANDS.
- 9. ALL PIPE SHALL BE INSTALLED IN DRY CONDITIONS. WELL POINTING MAY BE REQUIRED AT THE DIRECTION OF THE ENGINEER. WELL POINTS OR SOCK PIPE MAY BE USED.
- 10. CONTRACTOR SHALL FOLLOW ALL OSHA REQUIREMENTS FOR CONSTRUCTION.
- 11. THE CONTRACTOR SHALL FOLLOW ALL CONDITIONS OF THE PERMIT REQUIREMENTS. SEE SPECIFICATIONS FOR COPY OF PERMITS.
- 12. THE PROJECT AREA MUST HAVE MINIMUM PERCOLATION RATE OF 5 IN/HR AT 95% MAXIMUM DENSITY.
- 13. ORGANIC, UNSUITABLE SOILS ON THE PROJECT SITE SHALL BE REMOVED AND REPLACED WITH CLEAN SAND MATERIAL OF WHICH NOT MORE THAN 15% BY DRY WEIGHT IS FINER THAN THE NUMBER 200 MESH SIEVE.
- 14. SATISFACTORY IMPORT MATERIALS CONSIST OF SOILS COMPLYING WITH AASHTO SOIL CLASSIFICATION GROUPS A-1, A-2-4, A-2-5, OR A-3.
- 15. FILL MATERIALS THAT ARE SATISFACTORY MUST BE FREE OF CLAY, ROCK, OR GRAVEL LARGER THAN 2 INCHES IN ANY DIMENSION, DEBRIS, WASTE, VEGETABLE, AND OTHER DELETERIOUS MATER AND LESS THAN 15% PASSING NO. 200 SEIVE.
- 16. STOCKPILE SATISFACTORY EXCAVATED MATERIALS UNTIL REQUIRED FOR FILL. PLACE, GRADE, AND SHAPE STOCKPILES FOR PROPER DRAINAGE.

UTILITY CONTACTS: OWNER BAY COUNTY TRAFFIC CITY OF PANAMA CITY KNOLOGY HOLDINGS COMCAST CABLE SOUTHERN LIGHT GULF POWER AT&T AT&T DISTRIBUTION TECO GAS

CONTACT BOB EDMUNDS MATT STANDLEY STEVE THOMAS JEFFERY SMITH ANDRO BRAMBLETT KENNY DOUGLAS NANCY SPENCE DANNEY WATSON ROLAND MOORE

PHONE 850-248-8760 850-872-3191 850-215-2138 850-770-8056 251-662-1170 850-505-5567 770-918-5424 334-850-7761 850-914-6129 EROSION AND SEDIMENT CONTROL NOTES

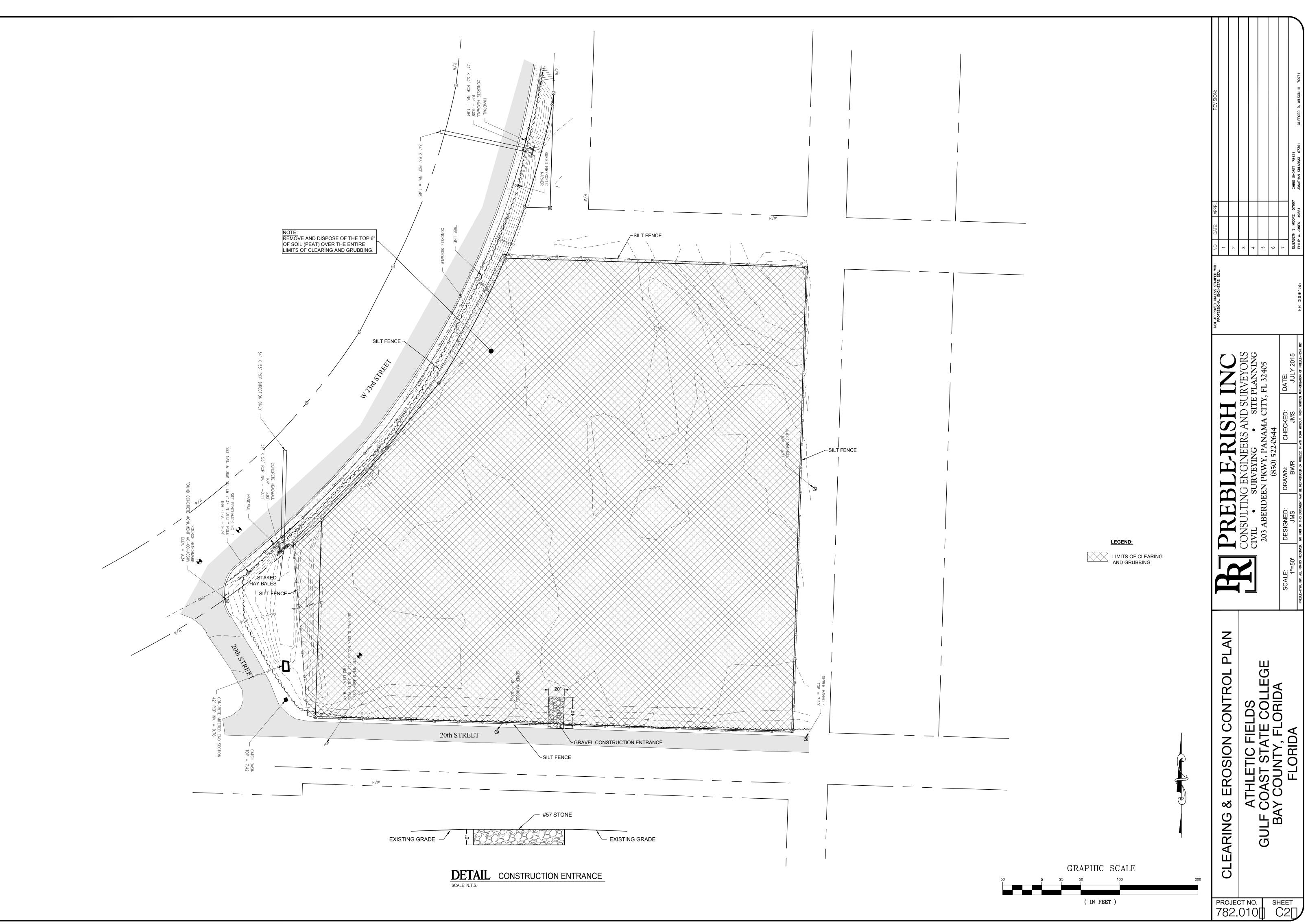
- CONTRACTOR SHALL STAGE AND TIME CONSTRUCTION OF EXPOSED SOIL AREAS AND THE TIME BETWEEN EXP AND FINISHING THE SOIL AREA.
- 2. AS SOON AS GRADING IS COMPLETE IN AN AREA, THE STABILIZE THE SOIL. FOR LONG, NARROW AREAS, THE STABILIZE CONTINUOUSLY DURING GRADING OPERATI AREAS SHOULD BE STABILIZED WITH TEMPORARY ERC GRADING AND STABILIZATION WILL NOT BE PERFORME FAILURE TO STABILIZE EXPOSED SOIL AREAS IN A TIME GRADING MAY BE CONSIDERED A VIOLATION OF CHAP AND/OR 17/25, FLORIDA ADMINISTRATIVE CODE, BY TH OF ENVIRONMENTAL PROTECTION (FDEP) AND SUBJEC ACTION, PURSUANT TO SECTION 403.121-403.161 FLOF
- 3. IT SHALL BE THE RESPONSIBILITY OF THE CONTRACTO TO PROVIDE EROSION CONTROL UNLESS ANOTHER PA PREVIOUSLY SPECIFIED AS RESPONSIBLE FOR THE ER ASSOCIATED WITH THAT TASK. IN THE EVENT ANOTHE RESPONSIBLE FOR EROSION CONTROL, THE CONTRAC RESPONSIBLE FOR COORDINATION WITH THE PARTY R EVENT THAT DAMAGE TO THE CONSTRUCTED ITEM RES LACK OF EROSION CONTROL, THE CONTRACTOR SHAL THE ITEM AT NO CHARGE TO THE OWNER.
- 4. TEMPORARY EROSION CONTROL SHALL CONSIST OF T TEMPORARY MULCH, TEMPORARY SOD, ARTIFICIAL CO OR STRAW, SILT FENCES, AND TURBIDITY BARRIERS. T CONTROL SHALL BE IN ACCORDANCE WITH SECTION 1 DEPARTMENT OF TRANSPORTATION (FDOT) STANDARD
- PERMANENT EROSION CONTROL SHALL CONSIST OF SI HYDRO-SEEDING, SOD, AND/OR ARTIFICIAL COVERING EROSION CONTROL SHALL BE IN ACCORDANCE WITH S OF THE FDOT STANDARD SPECIFICATIONS. SEED OR G MATCH EXISTING OR BE AS SPECIFIED BY OWNER UNLI OTHERWISE.
- GRASS BY SEEDING SHALL BE IN ACCORDANCE WITH S 982, AND 983 OF FDOT STANDARD SPECIFICATIONS. TH ONLY IN AREAS SUBJECT TO LIGHT EROSION SUCH AS
- GRASS BY HYDRO-SEEDING SHALL BE IN ACCORDANCE 570, 981, 982, AND 983 OF FDOT STANDARD SPECIFICAT MAY BE USED FOR FLAT AREAS AND SIDE SLOPES WHIT DRAINAGE DITCHES OR LARGE SWALES MUST HAVE AD BESIDES HYDRO-SEEDING.
- 8. GRASS AND MULCH SHALL BE IN ACCORDANCE WITH S 982, AND 983 OF FDOT STANDARD SPECIFICATIONS. GF BE USED IN ALL AREAS EXCEPT LARGE SWALES OR DIT BE ANCHORED IN ACCORDANCE WITH SECTION 570. SC ACCORDANCE WITH SECTIONS 104, 575, 981, 982, AND S SPECIFICATIONS. SOD MAY BE USED IN ALL AREAS FO THAN 2:1. SOD SHOULD NOT BE USED ON SLOPES GRE. EROSION CONTROL BLANKETS WITH GRASSING OR OT STABILIZATION TECHNIQUES SHOULD BE USED ON SLO SOD SHALL BE STAGGERED SO AS TO AVOID A CONTIN WITH SLOPES 3:1 OR STEEPER, EACH PIECE OF SOD SF SOD PEGS. IN DIFFICULT SOIL CONDITIONS WITH STEE NECESSARY TO COVER SOD WITH ARTIFICIAL COVERING MESH UNTIL SOD BECOMES ESTABLISHED.
- 9. TEMPORARY EROSION CONTROL BY ARTIFICIAL COVEL OF STRAW BLANKETS, COCONUT FIBER BLANKETS, PO JUTE MESH, AND DRAINAGE FABRICS. MATERIALS SHA ACCORDANCE WITH MANUFACTURER'S RECOMMENDA BE INCLUDED IF MATERIAL REQUIRES VEGETATION TO
- 10. THE CONTRACTOR IS TO PROVIDE EROSION CONTROLA BARRIER (HAY BALES, SILT FENCE, TURBIDITY BARRIEI THE CONSTRUCTION DRAWINGS) TO PREVENT SILTATION PROPERTY, STREETS, STORM SEWERS, WATERWAYS, A JURISDICTIONAL AREAS. IF, IN THE OPINION OF THE EN REGULATORY AUTHORITIES, EXCESSIVE QUANTITIES OF TRANSPORTED OFFSITE BY EROSION OR STORM WATE CONTRACTOR SHALL IMPROVE CONDITIONS TO THE SA ENGINEER AND/OR AUTHORITIES IN NO CASE SHALL CO COMMENCE PRIOR TO INSTALLATION OF EROSION CON BARRIER.
- 11. CONTRACTOR SHALL PLACE STRAW, MULCH, OR OTHE ON GROUND IN AREAS WHERE CONSTRUCTION-RELATI ENTER AND EXIT SITE.
- 12. IF WIND EROSION BECOMES SIGNIFICANT DURING CON CONTRACTOR SHALL STABILIZE THE AREA USING SPRI OTHER ACCEPTABLE METHODS.

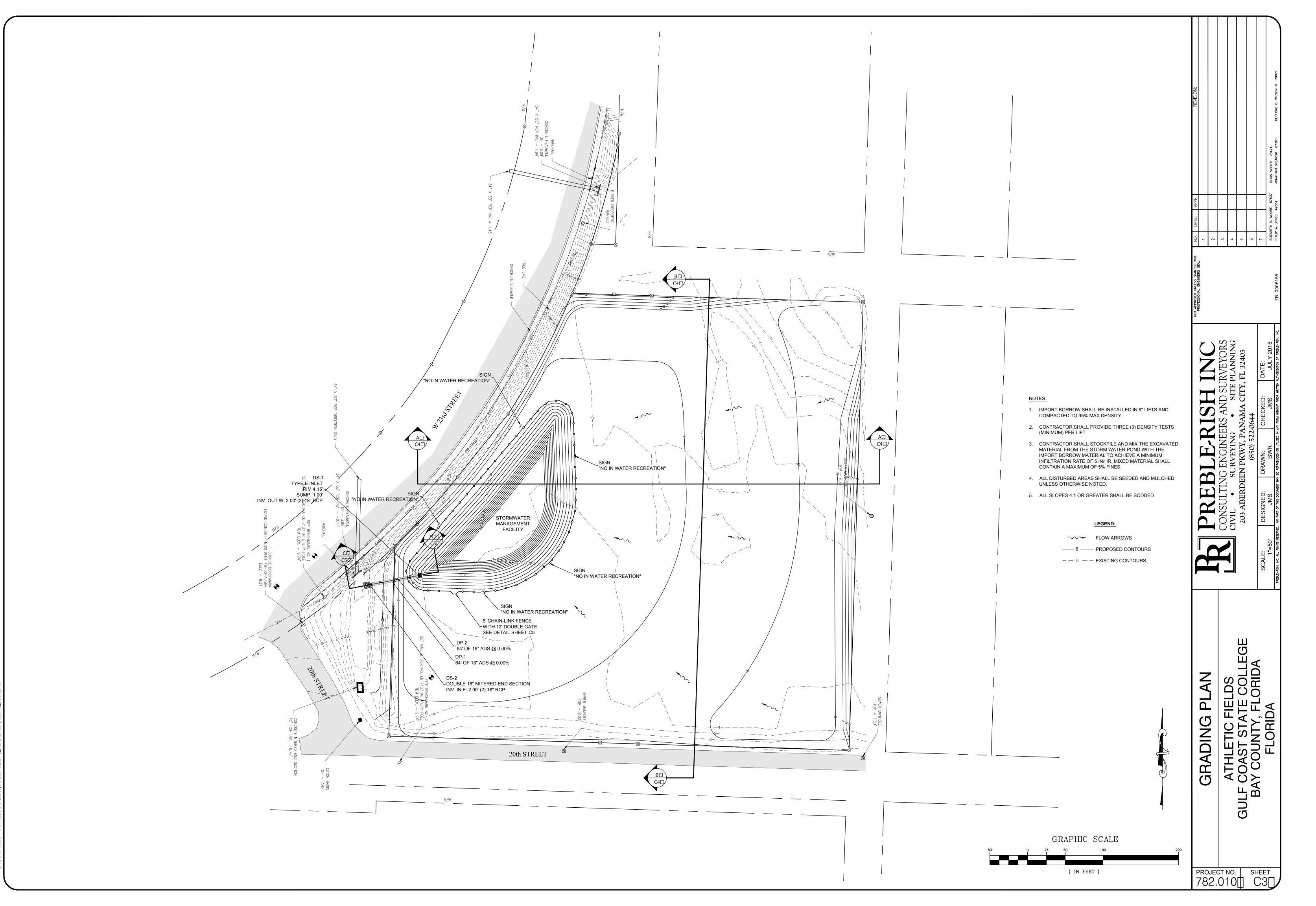
MAINTENANCE:

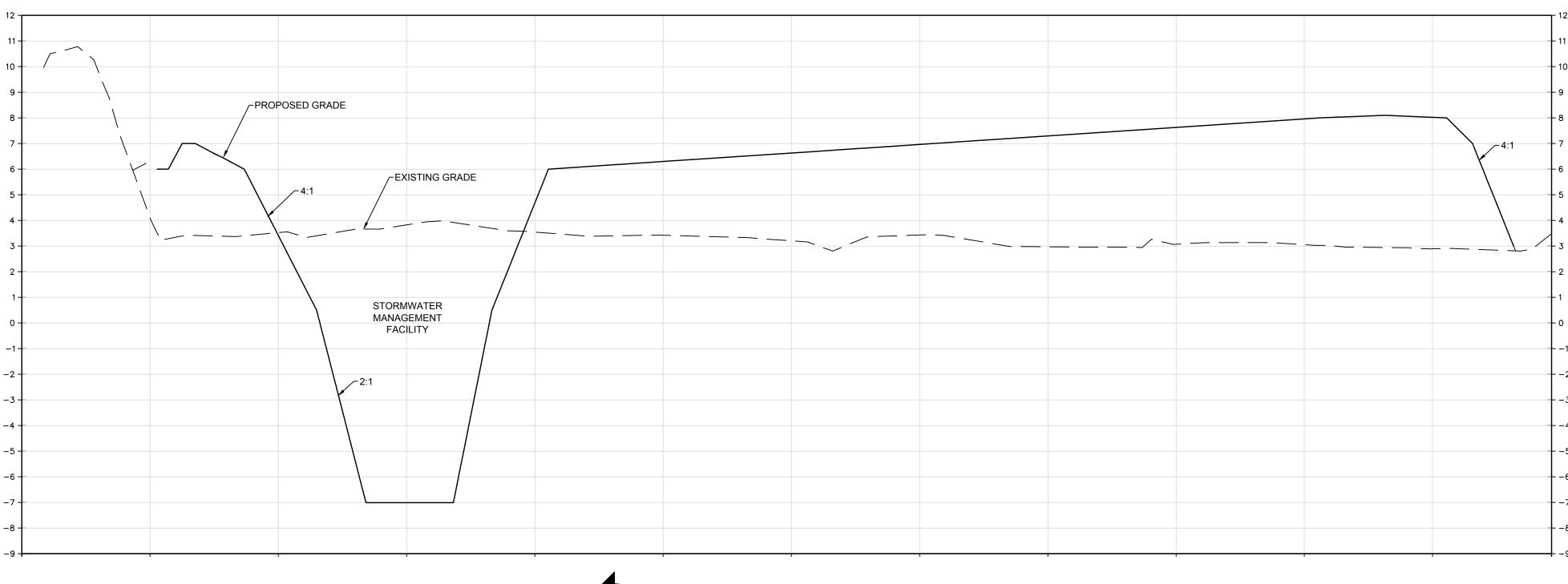
- 13. THE CONTRACTOR SHALL PROVIDE ROUTINE MAINTEN. AND TEMPORARY EROSION CONTROL FEATURES. UNTI COMPLETED AND ACCEPTED. THEN MAINTENANCE SHA WITH SECTION 104 OF THE FLORIDA DEPARTMENT OF T (FDOT) STANDARD SPECIFICATIONS OR BAY COUNTY S
- 14. SILT FENCES AND TURBIDITY BARRIERS SHALL BE CHE EFFECTIVENESS, BREACHES, AND ROUTINE MAINTENA

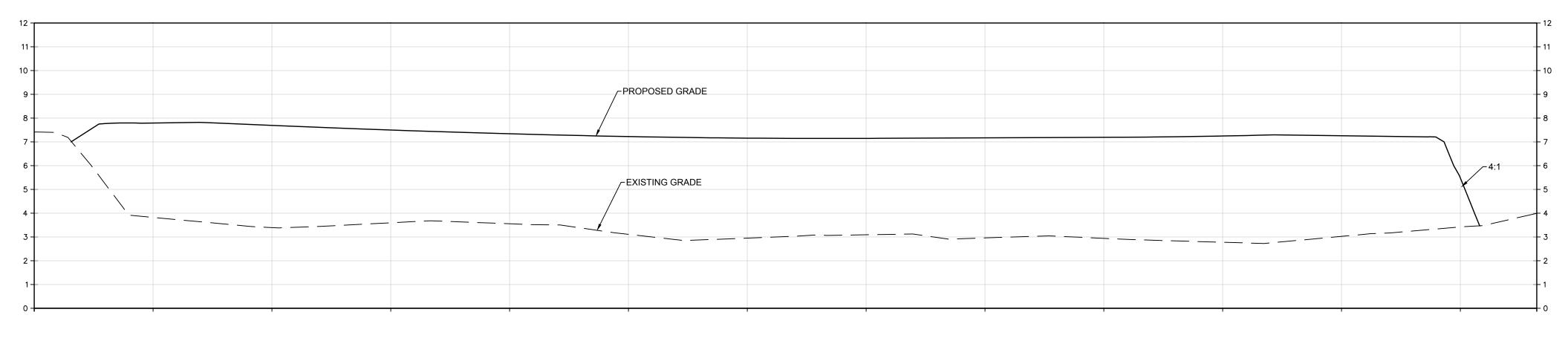
<u>=S:</u>				
ON TO MINIMIZE THE SIZE EXPOSING THE SOIL AREA				17907
E CONTRACTOR WILL HE CONTRACTOR SHALL TIONS. ROUGH GRADED ROSION CONTROL IF FINAL MED WITHIN FIVE (5) DAYS. MELY MANNER AFTER PTERS 17-3, 17-12, THE FLORIDA DEPARTMENT ECT TO CORRECTIVE DRIDA STATUTES. FOR PERFORMING A TASK PARTY HAS BEEN EROSION CONTROL HER PARTY IS ACTOR SHALL STILL BE TRESPONSIBLE. IN THE RESULTS ARE DUE TO ALL REPAIR OR REPLACE		REVISION:		CHRIS SHORTT 78424 JON-TH-N SKL-RSKI 67361 CLIFFORD D. WILSON III 70
TEMPORARY GRASS, COVERINGS, BALED HAY . TEMPORARY EROSION N 104 OF THE FLORIDA RD SPECIFICATIONS.		NO. DATE: APPR.	ω 4 ω φ	7 ELIZ-BETH S. MOORE 57607 PHILIP JONES 49551
SEED, SEED AND MULCH, IGS. PERMANENT H SECTIONS 570 AND 575 GRASS TYPE SHALL NLESS NOTED				
H SECTIONS 104, 570, 981, THIS SHALL BE USED AS FLAT AREAS.		NOT -PPROVED UNLESS ST-MPED WITH PROFESSION-L ENGINEERS SE-L		EB 0006155
CE WITH SECTIONS 104, ATIONS. HYDRO-SEEDING HICH DO NOT EXCEED 4:1. ADDITIONAL PROTECTION		NOT - PPP		<u>v</u>
I SECTIONS 104, 570, 981, GRASS AND MULCH MAY DITCHES. MULCH SHALL SOLID SOD SHALL BE IN D 983 OF FDOT STANDARD OR SIDE SLOPES LESS REATER THAN 1:2 (V:H). DITHER SLOPE LOPES GREATER THAN 1:2. INUOUS SEAM. IN AREAS SHALL BE PEGGED WITH EEP SLOPES, IT MAY RINGS SUCH AS JUTE ERINGS SHALL CONSIST YOLYESTER BLANKETS, HALL BE INSTALLED IN DATIONS. SEEDING SHALL YO FUNCTION PROPERLY. DU/ SEDIMENTATION IER, OR AS SPECIFIED IN TION OF ADJACENT S, AND WETLAND OR ENGINEER, AND/OR S OF MATERIAL ARE TER RUNOFF, THE SATISFACTION OF THE CONSTRUCTION, THE RINKLING IRRIGATION OR ENANCE OF PERMANENT VITIL THE PROJECT IS HALL BE IN ACCORDANCE F TRANSPORTATION.		REBLE-RISH INC	CONSULTING ENGINEERS AND SURVEYORS CIVIL • SURVEYING • SITE PLANNING 203 ABERDEEN PKWY, PANAMA CITY, FL 32405 (850) 522-0644	SCALE: DESIGNED: DRAWN: CHECKED: DATE: N.T.S. JMS BWR JMS JMS JULY 2015 PREBLE-RISH, INCLL RIGHTS RESERVED. NO P-RT OF THIS DOCUMENT M-Y BE REPRODUCED OR UTILZED IN -MY FORM WITHOUT PRIOR WRITTEN -UTHORIZ-TION OF PREBLE-RISH, INC.
ECKED DAILY FOR ANCE.		GENERAL NOTES	ATHLETIC FIELDS GULF COAST STATE COLLEGE	
		proje 782	ст NO. SI .010[] (





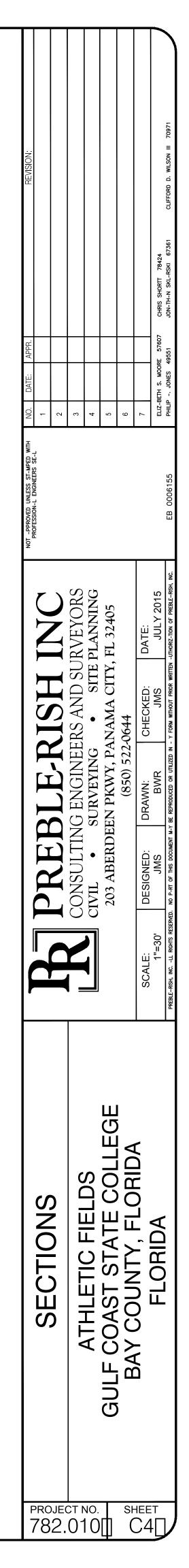


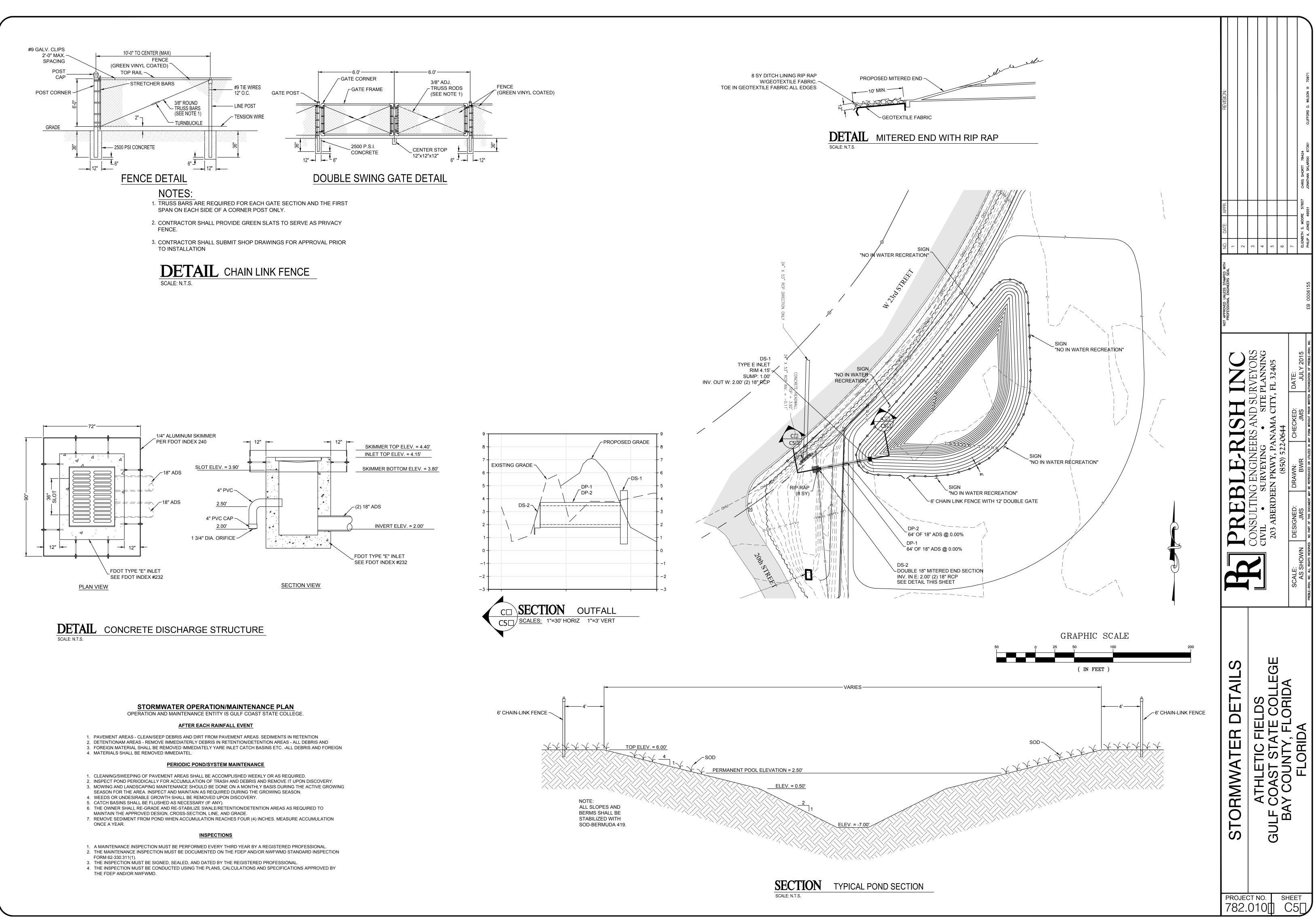












1.0 SITE DESCRIPTION

A. NATURE OF CONSTRUCTION ACTIVITY: GRADING WITH INSTALLATION OF A STORMWATER MANAGEMENT FACILITY.

B. SEQUENCE OF MAJOR SOIL DISTURBING ACTIVITIES:

THE FOLLOWING SEQUENCE OF MAJOR ACTIVITIES SHALL BE FOLLOWED UNLESS THE CONTRACTOR CAN PROPOSE AN ALTERNATIVE THAT IS EQUAL OR BETTER AT CONTROLLING EROSION AND SEDIMENT AND IS APPROVED BY THE ENGINEER. THE DETAILED SEQUENCE FOR THE ENTIRE PROJECT CAN VARY SIGNIFICANTLY FROM CONTRACTOR TO CONTRACTOR. THE CONTRACTOR IS RESPONSIBLE FOR PROVIDING A DETAILED SEQUENCE OF CONSTRUCTION FOR ALL CONSTRUCTION ACTIVIES IN SECTION 104 EROSION CONTROL PLANS. FOR EACH CONSTRUCTION PHASE, INSTALL PERIMITER CONTROLS AFTER NECESSARY CLEARING AND GRUBBING BUT BEFORE BEGINNING OTHER WORK FOR THE CONSTRUCTION PHASE. REMOVE PERIMETER CONTROLS ONLY

1. EARTHWORK ASSOCIATED WITH STORMWATER.

2. EARTHWORK ASSOCIATED WITH GRADING.

AFTER ALL UPSTREAM AREAS ARE STABILIZED.

<u>C. AREA ESTIMATES</u> TOTAL SITE AREA:

7.69 AC. 7.69 AC.

D. RUNOFF DATA: RUNOFF COEFFICIENT: BEFORE: 0.15 AFTER: 0.76

TOTAL AREA DISTURBED:

SOIL DATA:

HYDROLOGIC SOIL GROUP A/D

OUTFALL INFORMATION: THE DRAINAGE SYSTEM OUTFALLS TO STORMWATER MAINTENANCE FACILITIES AND ULTIMATELY TO ST. ANDREWS BAY.

E. SITE MAP:

THE TYPICAL SECTION SHEET AND LOCATION MAP ON THE KEY SHEET DESCRIBE THE SITE.

DRAINAGE PATTERNS:

EXISTING DRAINAGE FLOWS GENERALLY OVERLAND TO ADJACENT INLETS AND ULTIMATELY TO ST. ANDREW BAY.

APPROXIMATE SLOPES: 0 TO 5 PERCENT

AREA OF SOIL DISTURBANCE: ROADWAY, DRAINAGE, AND STORMWATER FACILITIES. AREAS NOT TO BE DISTURBED: DELINEATED WETLANDS.

LOCATIONS OF TEMPORARY CONTROLS: TEMPORARY STABILIZATION PRACTICES SHALL BE LOCATED AT PERIMETERS OF DISTURBED AREAS. LOCATIONS OF PERMANENT CONTROLS:

ALL DISTURBED AREAS SHALL BE SODDED. AREAS TO BE STABILIZED:

ALL DISTURBED AREAS SHALL BE STABILIZED WITH SOD.

SURFACE WATERS: N/A

DISCHARGE POINTS TO SURFACE WATERS: N/A

F. RECEIVING WATERS:

RUNOFF FROM THE PROJECT FLOWS TO ADJACENT UN-NAMED WETLANDS AND POSTEN BAYOU, AND ULTIMATELY TO ST. ANDREW BAY.

2.0 CONTROLS

A. EROSION AND SEDIMENT CONTROLS:

THE FOLLOWING DISCUSSION DEFINES GENERAL GUIDELINES FOR THE SEQUENCES OF CONSTRUCTION AND THE USE OF STABILIZATION AND STRUCTURAL PRACTICES. THE CONTRACTOR IS ALSO RESPONSIBLE FOR DOCUMENTING THIS PORTION OF THE SWPPP IN THE SECTION 104 EROSION CONTROL PLAN. ALL ITEMS REPRESENTED IN THE FOLLOWING DISCUSSION ARE TREATED IN DETAIL IN THE "FLORIDA DEPARTMENT OF TRANSPORTATION STANDARD SPECIFICATIONS FOR ROAD AND BRIDGE CONSTRUCTION" (2010). THE CONTRACTOR SHALL GENERATE AN IMPLEMENTATION SCHEDULE FOR EACH PHASE OF CONSTRUCTION OPERATIONS OR ACTIVITIES.

1. STABILIZATION PRACTICES:

IN THE SECTION 104 EROSION CONTROL PLAN, THE CONTRACTOR SHALL DESCRIBE THE STABILIZATION PRACTICES PROPOSED TO CONTROL EROSION. THE CONTRACTOR SHALL INITIATE ALL STABILIZATION MEASURES AS SOON AS PRACTICAL BUT IN NO CASE IN MORE THAN 7 DAYS. THE STABILIZATION PRACTICES SHALL INCLUDE AT LEAST THE FOLLOWING. UNLESS

MORE THAN 7 DAYS. THE STABILIZATION PRACTICES SHALL INCLUDE AT LEAST THE FOLLOWING, UNLESS OTHERWISE APPROVED BY THE ENGINEER.

PERMANENT:

SOD IN ACCORDANCE WITH SPECIFICATION SECTION 575. ALL STABILIZATION PRACTICES SHALL BE INITIATED AS SOON AS PRACTICABLE IN PORTIONS OF THE SITE WHERE CONSTRUCTION ACTIVITIES ARE TEMPORARILY OR PERMANENTLY CEASED. THE CONTRACTOR IS ALSO RESPONSIBLE FOR DOCUMENTING THIS PORTION OF THE SWPPP ON THE SECTION 104 EROSION CONTROL PLAN.

TEMPORARY:

SEED AND MULCH AND SOD IN ACCORDANCE WITH SPECIFICATION SECTION 104.

2. STRUCTURAL PRACTICES:

ALL SEDIMENT CONTROLS SHALL BE IN PLACE PRIOR TO ANY SOIL DISTURBING ACTIVITY UPSTREAM OF THE CONTROL. THE CONTRACTOR IS ALSO RESPONSIBLE FOR DOCUMENTING THIS PORTION OF THE SWPPP ON THE SECTION 104 EROSION CONTROL PLAN.

TEMPORARY:

SEDIMENT BARRIERS, TURBIDITY BARRIERS AND INLET PROTECTION

B. STORMWATER MANAGEMENT:

STORMWATER WILL BE CONVEYED OVERLAND BY SHEET FLOW INTO THE STORMWATER FACILITY, THEN DISCHARGE THROUGH AN EXISTING PIPE TO POSTEN BAYOU AND ULTIMATELY ST. ANDREW BAY.

C. OTHER CONTROLS

D. APPROVED STATE AND LOCAL PLANS AND PERMITS:

FDEP, NMFWMD, ACOE (DREDGE AND FILL PERMIT)

1. WASTE DISPOSAL:

IN THE SECTION 104 EROSION CONTROL PLAN, THE CONTRACTOR SHALL DESCRIBE PROPOSED METHODS TO PREVENT THE DISCHARGE OF SOLID MATERIALS, INCLUDING BUILDING MATERIALS, TO WATERS OF THE UNITED STATES. THE PROPOSED METHODS SHALL INCLUDE AT LEAST THE FOLLOWING, UNLESS OTHERWISE APPROVED BY THE ENGINEER.

PROVIDE LITTER CONTROL AND COLLECTION WITHIN THE PROJECT DURING CONSTRUCTION ACTIVITIES. DISPOSE OF ALL FERTILIZER OR OTHER CHEMICAL CONTAINERS ACCORDING TO EPA'S STANDARD PRACTICES

AS DETAILED BY THE MANUFACTURER.

DISPOSE OF SOLID MATERIALS INCLUDING BUILDING AND CONSTRUCTION MATERIALS OFFSITE BUT NOT IN SURFACE WATERS OR WETLANDS.

2. OFFSITE VEHICLE TRACKING:

IN THE SECTION 104 EROSION CONTROL PLAN, THE CONTRACTOR SHALL DESCRIBE THE PROPOSED METHODS FOR MINIMIZING OFFSITE VEHICLE TRACKING OF SEDIMENTS AND GENERATING DUST. UNLESS APPROVED BY THE ENGINEER, THE PROPOSED METHODS SHALL INCLUDE AT LEAST THE FOLLOWING.

COVERING LOADED HAUL TRUCKS WITH TARPAULINS.

REMOVING EXCESS DIRT FROM ROADS DAILY.

STABILIZING CONSTRUCTION ENTRANCES ACCORDING TO DESIGN STANDARD 106.

USING ROADWAY SWEEPERS AND WATER TRUCKS DURING DUST GENERATING ACTIVITIES SUCH AS EXCAVATION AND MILLING OPERATIONS.

3. STATE AND LOCAL REGULATIONS FOR WASTE DISPOSAL, SANITARY SEWER OR SEPTIC TANK:

IN THE SECTION 104 EROSION CONTROL PLAN, THE CONTRACTOR SHALL DESCRIBE THE PROPOSED PROCEDURES TO COMPLY WITH APPLICABLE STATE AND LOCAL REGULATIONS FOR WASTE DISPOSAL, SANITARY SEWER AND SEPTIC SYSTEMS.

4. FERTILIZERS AND PESTICIDES:

FERTILIZERS SHALL BE APPLIED ACCORDING TO SPECIFICATION SECTION 570 OR 577 OF THE FDOT STANDARD SPECIFICATIONS. THE CONTRACTOR IS ALSO RESPONSIBLE FOR DOCUMENTING THIS PORTION OF THE SWPPP ON THE SECTION 104 EROSION CONTROL PLAN.

5. TOXIC SUBSTANCES:

IN THE SECTION 104 EROSION CONTROL PLAN, THE CONTRACTOR SHALL PROVIDE A LIST OF TOXIC SUBSTANCES THAT ARE LIKELY TO BE USED ON THE JOB AND PROVIDE A PLAN ADDRESSING THE GENERATION, APPLICATION, MIGRATION, STORAGE AND DISPOSAL OF THESE SUBSTANCES.

3.0 MAINTENANCE:

PROPOSED REPLACEMENT ITEM	MAINTENANCE	INTERVAL
SILT FENCE	IN ACCORDANCE WITH SECTION 104	1 YEAR
INLET PROTECTION	REMOVE MILLED MATERIAL AND DEBRIS FROM BAGS TO KEEP FROM ENTERING TRAFFIC LANE AND CURB INLETS	1 YEAR

THE CONTRACTOR IS ALSO RESPONSIBLE FOR DOCUMENTING THIS PORTION OF THE SWPPP ON THE SECTION 104 EROSION CONTROL PLAN

4.0 INSPECTIONS:

QUALIFIED PERSONNEL SHALL INSPECT THE FOLLOWING ITEMS AT LEAST ONCE EVERY SEVEN CALENDAR DAYS AND WITHIN 24 HOURS OF THE END OF A STORM THAT IS 0.5 INCHES OR GREATER. THE ENGINEER SHALL BE RESPONSIBLE FOR COMPLETING THE WEEKLY INSPECTION REPORT FORM AND SUBMISSION OF THE FORM TO THE FDOT CENTRAL OFFICE ON A MONTHLY BASIS. WHERE SITES HAVE BEEN FINALLY STABILIZED, INSPECTIONS SHALL BE CONDUCTED AT LEAST ONCE EVERY MONTH.

- POINTS OF DISCHARGE TO WATERS OF THE UNITED STATES

- DISTURBED AREAS OF THE SITE THAT HAVE NOT BEEN FINALLY STABILIZED

- STRUCTURAL CONTROLS

- AREAS USED FOR STORAGE OF MATERIALS THAT ARE EXPOSED TO PRECIPITATION

- LOCATIONS WHERE VEHICLES ENTER OR EXIT THE SITE

5.0 NON-STORMWATER DISCHARGES:

THE CONTRACTOR IS ALSO RESPONSIBLE FOR DOCUMENTING THIS PORTION OF THE SWPPP ON THE SECTION 104 EROSION CONTROL PLAN. IF CONTAMINATED SOIL OR GROUNDWATER IS ENCOUNTERED, CONTACT DISTRICT HAZARDOUS MATERIALS COORDINATOR ALAN HAGANS AT (850) 415-9511.

PHASING OF IMPLEMENTATION

PHASE I - INSTALLATION OF ENVIRONMENTAL CONTROL FEATURES

ENVIRONMENTAL CONTROL FEATURES AS PROVIDED IN PLANS QUANTITIES ARE TO BE INSTALLED THROUGHOUT THE CONSTRUCTION LIMITS, AT ENVIRONMENTALLY SENSITIVE AREAS AS SHOWN ON THE PLANS, OR AT AREAS AS DIRECTED BY THE PROJECT ADMINISTRATOR. THESE FEATURES INCLUDE, BUT ARE NOT LIMITED TO, SILT FENCE, SYNTHETIC BALES, ETC.

PHASE II - DRAINAGE SYSTEM OR STRUCTURE ENVIRONMENTAL CONTROL FEATURES

ENVIRONMENTAL CONTROL FEATURES AS PROVIDED IN PLANS QUANTITIES ARE TO BE INSTALLED AT ALL AREAS OF EXCAVATION OR FILL FOR DRAINAGE SYSTEM OR STRUCTURE CONSTRUCTION PRIOR TO SUCH EXCAVATION OR FILL. ALL STREAMS OR DITCHES ARE TO BE PROTECTED FROM EROSION OR SILTATION BY METHODS DETAILED IN THE STANDARD INDICES. THESE INCLUDE SILT FENCE, SYNTHETIC BALES, ETC.

PHASE III - MAINTENANCE OF ENVIRONMENTAL CONTROL FEATURES

ALL ENVIRONMENTAL CONTROL FEATURES ARE TO BE MAINTAINED THROUGHOUT THE LIFE OF THE PROJECT AS NECESSARY FOR THE VARIOUS CONSTRUCTION PHASES. THE CONTRACTOR MUST INSURE THAT ALL OF THESE FEATURES FUNCTION PROPERLY AT ALL TIMES.

GENERAL NOTES

LIMITS.

1. THE CONTRACTOR MAY CONSTRUCT THE PROJECT IN SEGMENTS BUT EACH OF THE ABOVE PHASES MUST BE FOLLOWED FOR EACH SEGMENT.

2. ALL EROSION AND MATERIAL DEPOSITS MUST BE CONTAINED WITHIN THE PROJECT LIMITS OR PROJECT SEGMENT

URVEYORS URVEYORS F PLANNING Y, FL 32405	ERS AND SI • SITE ANAMA CITY 2.0644 CHECKED:	BLE-F VG ENGINE SURVEYING SURVEYING SURVEYING SURVEYING (850) 522 (850) 522	CONSULTIN CONSULTIN CIVIL 203 ABERDI 203 ABERDI	SCALE:
				NTC
JULY 2015	SML	BWR	SML	N.T.S.
JULY 2015	SML	BWR	SML	N.T.S.
JULY 2015	JMS	BWR	SML	N.T.S.
JULY 2015	JMS	BWR	JMS	N.T.S.
				NTC
	1			
			הבטופועבע.	OCALE.
	6-0044	77C (NCO)		
	0644			
Y FL 37405			1014 A K H K I) H	
			TUULUT SOO	
くアット	アアくアノ			
I	INCEYORS BPLANNING 7, FL 32405	ERS AND SURVEYORS • SITE PLANNING ANAMA CITY, FL 32405 2-0644 CHECKED: DATE:	BLE-RISH INC IG ENGINEERS AND SURVEYORS SURVEYING • SITE PLANNING SURVEYING • SITE PLANNING SURVEYING • SITE PLANNING (850) 522-0644 (850) 522-0644 DRAWN: CHECKED: DATE:	DULTIN ULTIN BERDEI

